

Hilmar Cheese Company

Have you ever seen a 640 pound block of Cheese?

Save the date of July 14th and you'll be able to see one being made.

We are planning a ride through the Gold Country and on to the Hilmar Cheese Company in Hilmar for a look at cheese making in the largest cheese manufacturing plant in the world. They produce 1.4 million pounds of cheese here every day and they do it in 640 pound blocks.

We are going to have a Sandwich Buffet lunch at Hilmar that includes the following: Hilmar Cheese Soup Green Salad with Roasted Almonds Your choice of Honey Ham with Cheddar Roast Turkey with Jack Roast Beef with Pepper Jack Sandwich's are 1/2's and you have a choice of: 2 halves or one whole sandwich Cream Cheese Brownie for Dessert

Lunch is \$16.00 per person, inclusive.

We are planning to take 30 cars for this tour. The ride down is a little long, 4 hours not including our refreshment stop. We are planning to leave at 7:30 am from the OC so that we can be in Hilmar by noon. Plan on $2\frac{1}{2}$ hours for lunch and an informative visual tour of the cheese plant. The ride home will be on either Hwy 99 or Hwy 5. It should take around 2 hours.

If you would like to join us, drop Gary Musser an email at: (See LHSCG Roster for email address)

I'll ask for your lunch payment when we get closer to going.









1. Head north on Orchard Creek Ln toward Del Webb Blvd

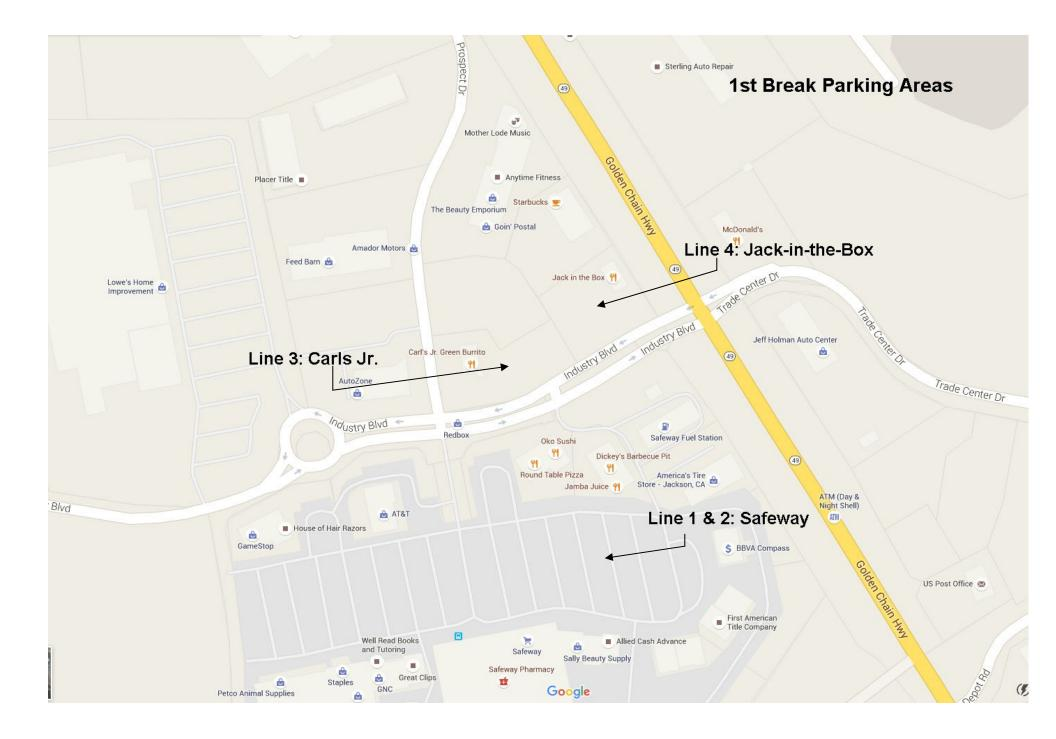
Turc	e Sierra College Blvd, Laird Rd, Auburn Folsom Rd, El Dorado Hills Blvd, … and CA-49 S to Industry	1 h 19 min (53.6 mi)
₽	2. Turn right onto Del Webb Blvd	
٦	3. Turn left onto Stoneridge Blvd	0.4 m
٦	4. Turn left onto Twelve Bridges Dr	1.1 m
₽	5. Turn right onto Sierra College Blvd	1.2 m
٦	6. Turn left onto Brace Rd	4.9 m
٢	7. Slight right onto Laird Rd	1.2 m
٦	8. Turn left onto Cavitt Stallman Rd	3.3 m
L,	9. Turn right onto Auburn Folsom Rd	472 f
1	10. Continue onto Folsom-Auburn Rd	3.9 m
٦	11. Use the left 2 lanes to turn left onto Folsom Lake Crossing	0.7 m
1	12. Continue onto E Natoma St	1.9 m
4	13. Turn left onto Green Valley Rd	
		2.5 m

₽	14.	Turn right onto Francisco Dr	
L	15.	Turn right onto El Dorado Hills Blvd	0.5 mi
1	16.	Continue onto Latrobe Rd	3.6 mi
4	17.	Turn left onto CA-16 E	16.9 mi
٣	18.	Slight right toward CA-49 S	2.7 mi
٣	19.	Slight right onto CA-49 S	0.2 mi
			7.3 mi
Drive	to In	ndustry Blvd	1 min (0.2 mi)
₽	20.	Turn right onto Industry Blvd	
٦	21.	Turn left at Prospect Dr	0.1 mi
1	22.	Continue straight onto Industry Blvd	36 ft
			217 ft

Safeway

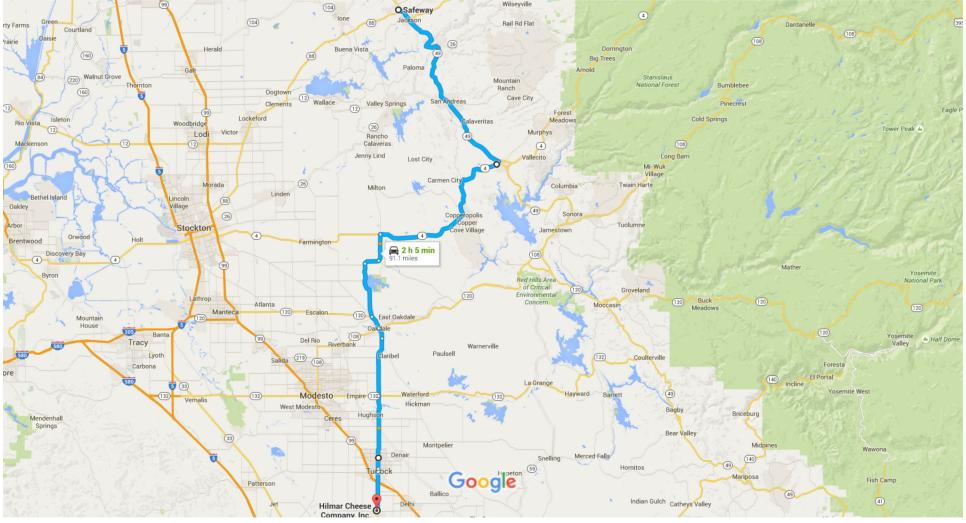
12110 Industry Boulevard, Jackson, CA 95642

These directions are for planning purposes only. You may find that construction projects, traffic, weather, or other events may cause conditions to differ from the map results, and you should plan your route accordingly. You must obey all signs or notices regarding your route.



Google Maps Safeway to Hilmar Cheese Company, Inc., Hilmar, CA

Drive 91.1 miles, 2 h 5 min



Map data ©2016 Google 5 mi

Safeway

12110 Industry Boulevard, Jackson, CA 95642

Follow Industry Blvd to CA-49 S

1	1.	Head north on Industry Blvd	1 min (0.2 mi)
L+	2.	Turn right to stay on Industry Blvd	217 ft
			0.1 m
=ollo	w C	A-49 S and CA-4 W to Milton Rd in Stanislaus County	1 h 0 m in (51 0 m i
L,	3.	Turn right onto CA-49 S	1 h 3 min (51.8 mi)
4	4.	Use the left 2 lanes to turn left onto CA-49 S/CA-88 E Continue to follow CA-49 S	0.4 m
₽	5.	Turn right onto CA-4 W	28.2 m 23.2 m
ake	26 I	Vile Rd to CA-120 E in East Oakdale	15 min (12.0 mi
٦	6.	Turn left onto Milton Rd	15 min (12.9 mi)
1	7.	Continue onto E Sonora Rd	
1	8.	Continue onto 26 Mile Rd	2.0 m
			7.4 m
ካ	9.	Turn left onto CA-120 E	4 min (1.8 mi)
ollo	w A	lbers Rd and Geer Rd to Lander Ave in Turlock	
			32 min (10.3 mi

1	10.	Continue straight onto S Yosemite Ave	
1	11.	Continue onto Albers Rd	1.4 mi
1	12.	Continue onto Geer Rd	——— 7.7 mi
٦	13.	Use the left 2 lanes to turn left onto N Golden State Blvd	9.7 mi
L,	14.	Turn right onto E Olive Ave	0.3 mi
			0.2 mi
1	15.	Continue straight onto Lander Ave	— 9 min (5.0 mi)
L,	16.	Turn right	(
•			39 s (0.1 mi)

Hilmar Cheese Company, Inc.

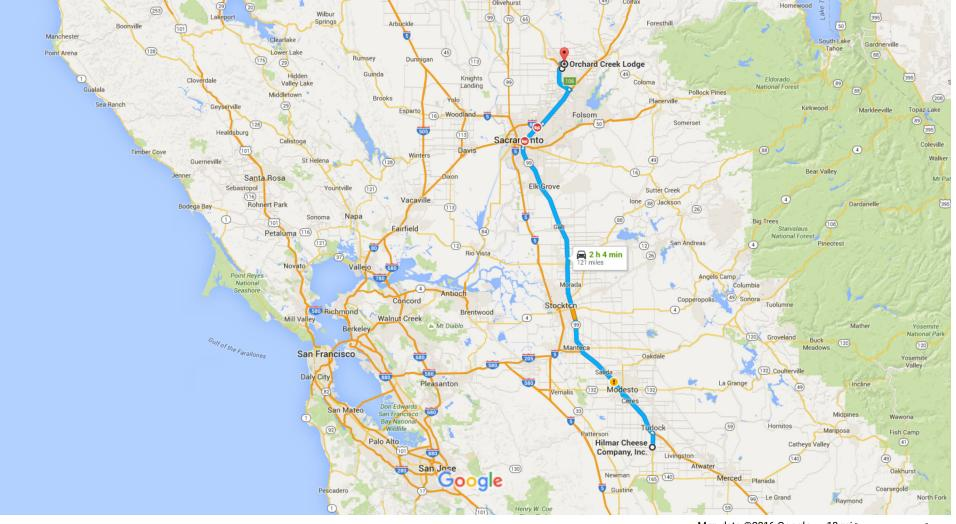
8901 North Lander Avenue, Hilmar, CA 95324

These directions are for planning purposes only. You may find that construction projects, traffic, weather, or other events may cause conditions to differ from the map results, and you should plan your route accordingly. You must obey all signs or notices regarding your route.



Google Maps Hilmar Cheese Company, Inc., Hilmar, CA to Orchard Creek Lodge

Drive 121 miles, 2 h 4 min



Map data ©2016 Google 10 mi

Hilmar Cheese Company, Inc.

8901 North Lander Avenue, Hilmar, CA 95324

Get on CA-99 N in Turlock

1	1.	Head east toward CA-165 S	
٦	2.	Turn left onto CA-165 N/Lander Ave	0.1 mi
*	3.	Use the left 2 lanes to turn left to merge onto CA-99 N toward Sacramento	3.7 mi
Con	tinue	on CA-99 N. Take I-80 E to Twelve Bridges Dr in Lincoln. Take exit 313 from CA-65 N	0.2 mi
*	4.	Merge onto CA-99 N	1 h 45 min (113 mi)
Ŷ	5.	Keep left at the fork to stay on CA-99 N	41.6 mi
1	6.	Continue onto S Sacramento Fwy	44.1 mi 0.6 mi
1	7.	Continue onto Elvas Fwy	
1	8.	Continue onto I-80BL E	0.3 mi
٦	9.	Use the left 3 lanes to merge onto I-80 E toward Reno	8.1 mi
r	10.	Use the right 2 lanes to take exit 106 for CA-65 toward Lincoln/Marysville	——————————————————————————————————————
1	11.	Continue onto CA-65 N	0.6 mi
r	12.	Take exit 313 for Twelve Bridges Drive	6.6 mi
Ý	13.	Keep right at the fork, follow signs for 12 Bridges Drive E and merge onto Twelve Bridges Dr	0.3 mi
			0.1 mi

			— 9 min (3.2 mi)
\$	14.	Merge onto Twelve Bridges Dr	
L	15.	Turn right toward Twelve Bridges Dr	0.6 mi
L,	16.	Turn right toward Twelve Bridges Dr	148 ft
٦	17.	Turn left toward Twelve Bridges Dr	——— 131 ft
٦	18.	Turn left toward Twelve Bridges Dr	322 ft
٦	19.	Turn left toward Twelve Bridges Dr	——— 138 ft
L,	20.	Turn right onto Twelve Bridges Dr	436 ft
٦	21.	Turn left onto E Joiner Pkwy	0.1 mi
L,	22.	Turn right onto Del Webb Blvd	——— 1.4 mi
L,	23.	Turn right onto Orchard Creek Ln	0.8 mi
4	24.	Turn left	0.1 mi
			207 ft

Orchard Creek Lodge

965 Orchard Creek Lane, Lincoln, CA 95648

These directions are for planning purposes only. You may find that construction projects, traffic, weather, or other events may cause conditions to differ from the map results, and you should plan your route accordingly. You must obey all signs or notices regarding your route.